A PRACTICAL PERSPECTIVE ON KEY FACTORS FOR

APPLYING ECOSYSTEM SERVICE CLASSIFICATION

SYSTEMS IN DEVELOPING COUNTRIES

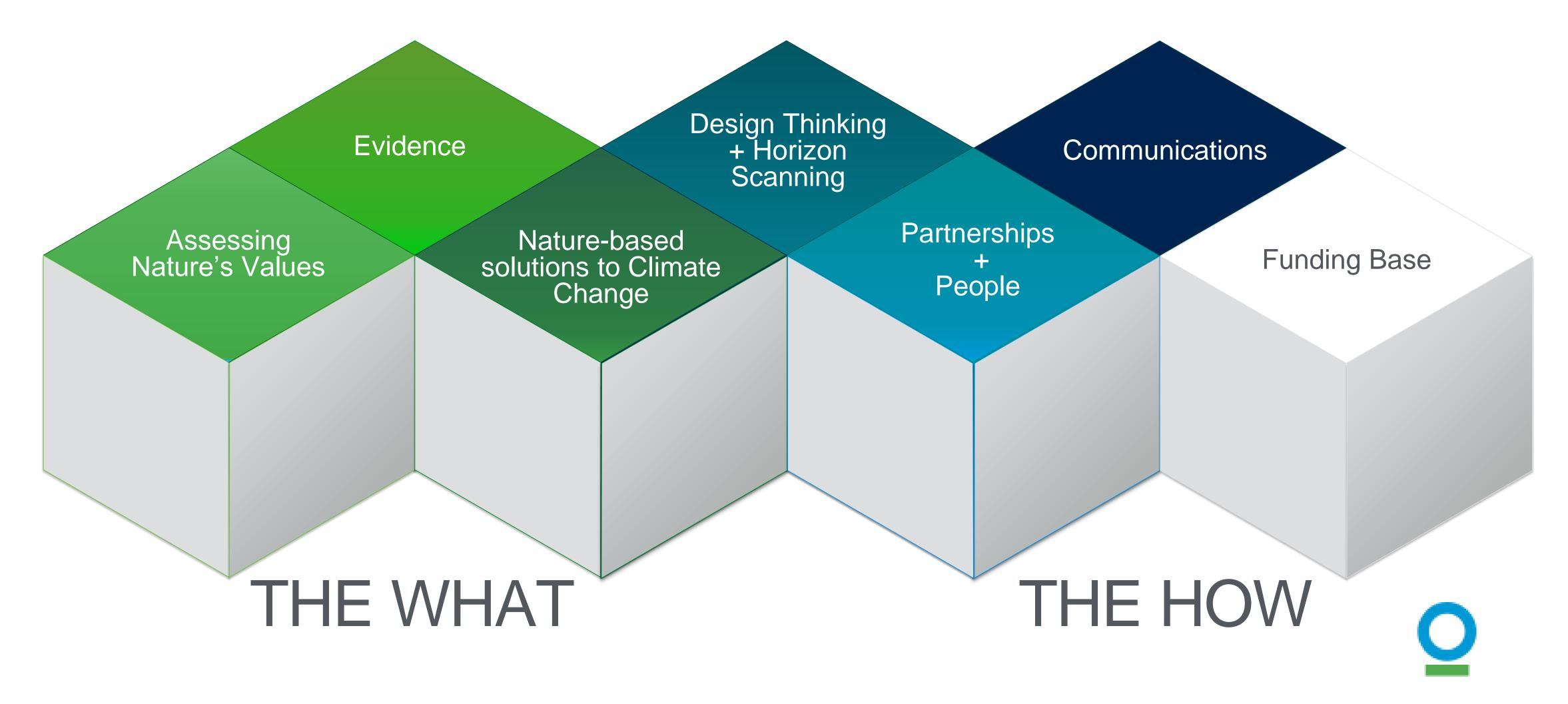
Daniel Juhn
Moore Center for Science at Conservation
International

Expert Workshop on Developing Ecosystem Service Classification(s) for Ecosystem Accounting – Taking Stock & Moving Forward

OUR GOAL

to generate the knowledge, tools, and decision support needed to advance nature-based solutions to climate change, sustainable production, and livelihoods.

MCS STRATEGIC FOUNDATION



"We need to take stock and attach value to our natural resources and ecosystems such that we may include their value in planning and decision making processes as well as in our national accounts and balance sheets"

President Ian Khama

President of Botswana

"Natural capital – our ecosystems, biodiversity, and natural resources – underpins economies, societies and individual well-being. The values of its myriad benefits are, however, often overlooked or poorly understood. They are rarely taken fully into account through economic signals in markets, or in day to day decisions by business and citizens, nor indeed reflected adequately in the accounts of society"

President Ellen Johnson Sirleaf
President of Liberia

CI'S PROGRAMIN NCA

Pilots in Ecosystem Accounting

- Peru
- Liberia and others

PAPA: Peru

Strategic Development

- NCA Strategy (Africa, Americas, Asia Pacific, Coastal/Oceans)
- Gaborone Declaration for the Sustainability of Africa



Mapping Essential Natural Capital

Amazonia, Cambodia, Madagascar and Liberia

KEY OPERATING THEMES

- We follow and promote the SEEA.
- We draw inspiration from folks like WAVES. Partnerships are vital.
- Pilot testing / R&D
- Conservation and sustainable development outcomes.
- Feed results and experience back to the community.
- Broader applications
- Useful to have an understanding of landscape, stakeholder objectives, and policy objectives when assessing ecosystems and their services



CURRENTISSUES

- Top down development of extent/condition ←→ Bottom up development of services
- A focus on process, but it takes time
- Data availability governs choice
- Bias towards certain services
- Coastal/Marine
- MENC as a means of laying some groundwork



KEY FACTORS: WHICH USERS DOES IT MATTER TO?

SCIENCE -POLICY - ADVOCACY

Community of Developers

- Robust
- Repeatable
- Cross comparable
- Data
- Etc.

Developing Countries

- Can facilitate better decisions
- Understanding the true value of nature
- Better planning
- Better management
- Better allocation
- Practical and policy relevant
- Has other applications: PES, SDG's.



KEY FACTORS (ENABLING/LIMITING)

- Policies
- Education, exposure
- Unclear Concepts and Scale Issues
- Data is limiting factor (but should not be)
- Structure and institutional arrangements
- Information infrastructure





ECOSYSTEM SERVICES

BIODIVERSITY CARBON STORAGE AVOIDED SEDIMENTATION ECOTOURISM TIMBER BUSHMEAT FIREWOOD WATER PROVISION



CONTRIBUTION OF ECOSYSTEMS TO THE REGIONAL ECONOMY WAS ESTIMATED AS 191 MILLION PERUVIAN SOL (ABOUT US\$58 MILLION)

WHICH WOULD REPRESENT THE EIGHTH BIGGEST SECTOR IN SAN MARTÍN.

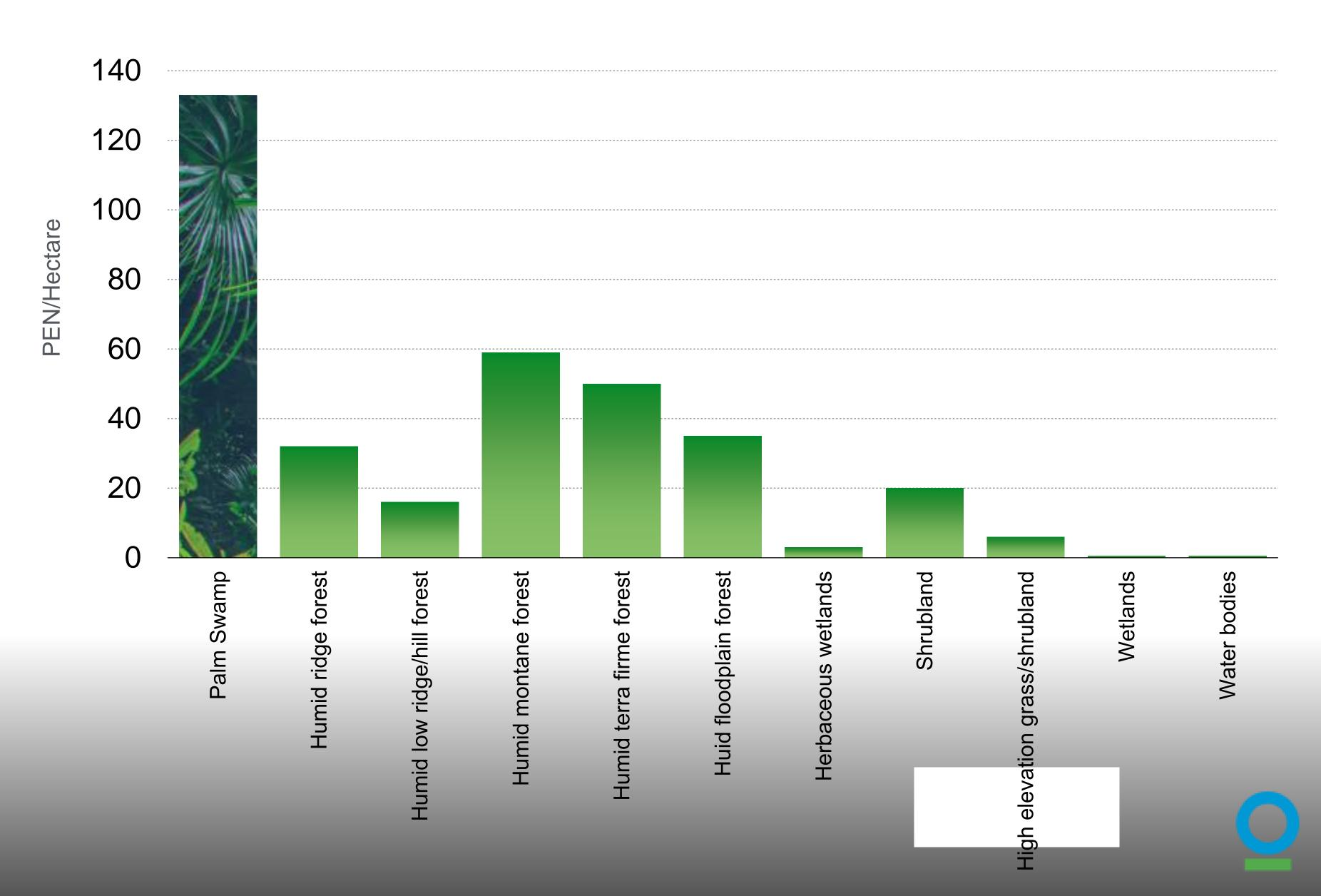
8TH OUT OF 32 SECTORS



AGUAJALE



HIGH VALUE ECOSYSTEMS





POST ACCOUNT POLICY APPLICATIONS (PAPA)

Developing indicators for land use planning, identification of critically important ecosystems, budget allocation and investments, development planning

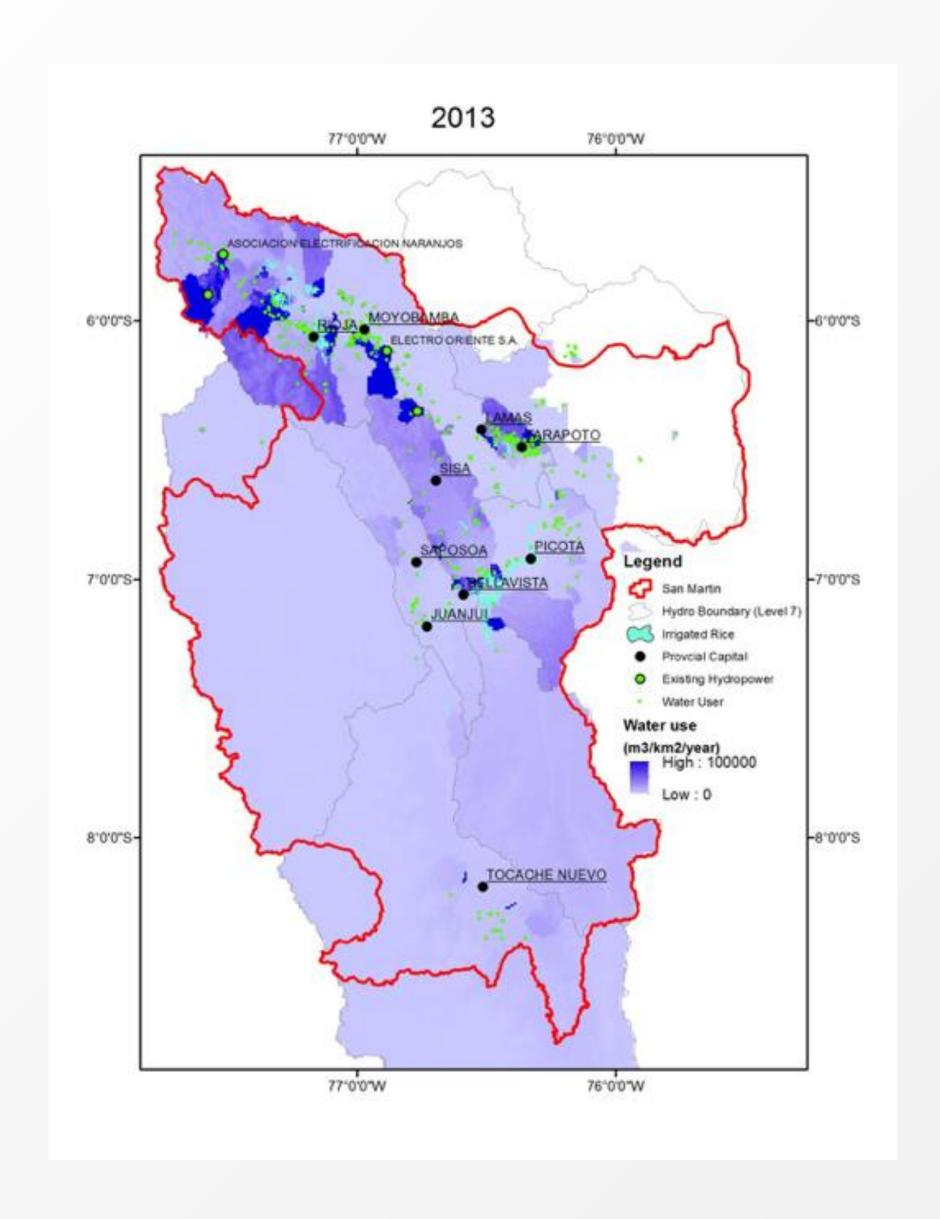
- Ecosystem Benefits Index (EBI)
- Environmental Performance Index (EPI)
- Ecotourism, rice and palm swamp, hydroelectricity

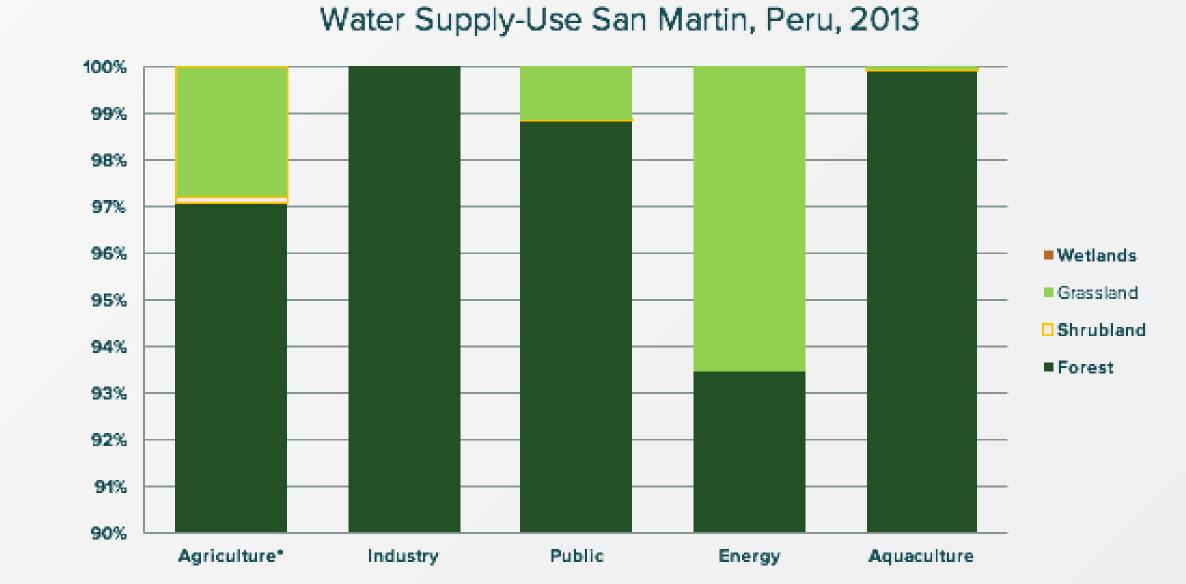
http://goo.gl/cvtUeO



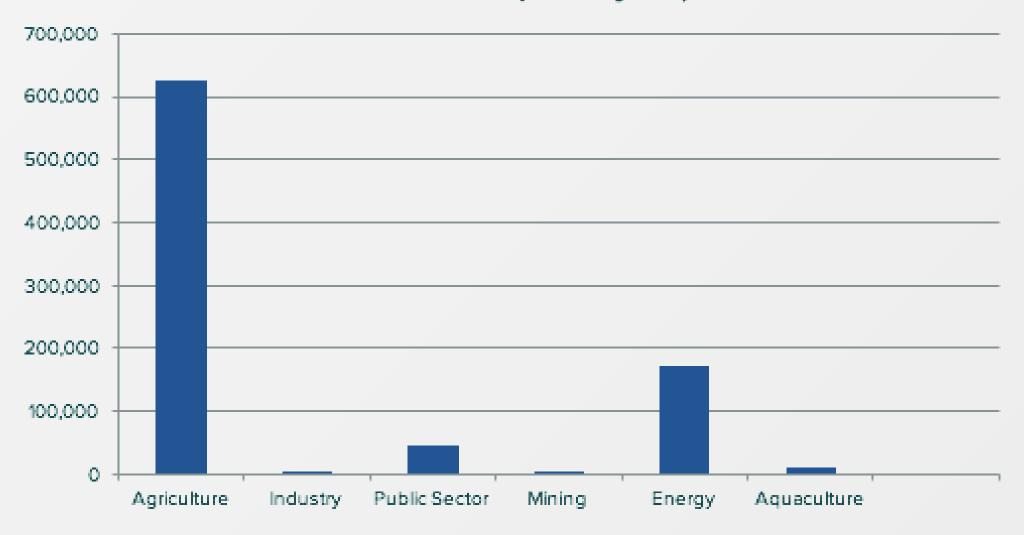


POST ACCOUNT INSIGHTS: FRESHWATER











LIBERIA: DATA COLLECTION AND LIT REVIEW

- GIS and tabular data
- Land cover, population & socioeconomic data, biodiversity, human demand for water / other natural resources
- Still many gaps

all	A	В	С	D	E	F
1	File path	File name	Type	What is it? (Rachel's best guess)	Potentially useful for analyses:	SOURCE
2	M:\Metrics\Liberia\01_Raw_data\Biodiversity	KbaMapGlobal_20150716_Liberia.shp	shp	KBAs from the global map (not the most up to date)		global KBA
3	M:\Metrics\Liberia\01_Raw_data\Biodiversity	LBR_KBA_GFWA_20160727.shp	shp	KBAs from CEPF 2015 Ecosystem Profile (latest)		Kellee Koen
1	M:\Metrics\Liberia\01_Raw_data\carto	LBR_Admin0_VMap0.shp	shp	Liberia country boundary (from global dataset)		Kellee Koen
	M:\Metrics\Liberia\01_Raw_data\Census 2008\Census atlas\Atlas	(multiple)	shp	Census statistics, by district (large admin units), from the Censu		LISGIS
5	M:\Metrics\Liberia\01_Raw_data\Census 2008\Census atlas\2008 census atlas	2008 Census Atlas-Final-edited version IV 122		Census Atlas, PDF format (report with print maps) - population,		LISGIS
	M:\Metrics\Liberia\01_Raw_data\Census 2008\Census atlas\Atlas	Location of Liberia	MXD	Map project for Census Atlas locator map (broken data path lini	•	LISGIS
	M::Metrics:Liberia:01_Raw_data:Costing Nature	(multiple)	tif	Outputs from Costing Nature ecosystem services modeling too		Rachel Neu
_	M:\Metrics\Liberia\01_Raw_data\Fisheries	FISH PRICE LISTING2.xlsx	Excel	1 =	NCA of fisheries	Stefania Sa
)		(multiple)		faults, dikes, fossil records (points), folds, lots of other geologic		LISGIS
_	M:\Metrics\Liberia\01_Raw_data\Geology\Shapefiles&Tables	linMinLocL	shp	diamond mines (lines)	beneficiaries	LISGIS
_	M:\Metrics\Liberia\01_Raw_data\Geology\Shapefiles&Tables	libMinLocP	points	mining locations (gold, hypersthene, lead, nickel, diamond, etc.)		LISGIS
	M:\Metrics\Liberia\01_Raw_data\Geology\Shapefiles&Tables	libMinLocA	shp	diamond mines (polygons)	beneficiaries	LISGIS
•	M:\Metrics\Liberia\01_Raw_data\Geology\Shapefiles&Tables	libgeoContactsArchive	Excel	Excel sheet with only a few rows		LISGIS
	M::Metrics:\Liberia\01_Raw_data\Geology\Shapefiles&Tables	libgeoDikesArchive	Excel	hansa da Casta w Mastle Sasting a Class	(LISGIS
	M:\Metrics\Liberia\01_Raw_data\Geology\Shapefiles&Tables	libgeo/MapUnitArchive	Excel		(generally useful)	LISGIS
<u> </u>	M:\Metrics\Liberia\01_Raw_data\Geology\Shapefiles&Tables	libgeoMapUnitsA	shp	appear to be geological formations but limited attributes (see Ex	t (generally useful)	LISGIS
5	M:\Metrics\Liberia\01_Raw_data\Infrastructure\Liberia Electricity Transmission Network	Liberia Electricity Transmission Network.shp	polyline			Jim Valenza
	M:\Metrics\Liberia\01_Raw_data\Infrastructure\Liberia Power Plants	Liberia Power Plants.shp	points		OTHER), SUM_MW (production capacity?), type (hydro, thermal)	Jim Valenza
	M:\Metrics\Liberia\01_Raw_data\Infrastructure	LBR_Electrical_NGA_20160708.shp	points	three electrical stations (Bushrod Island Generating station, LEC		Kellee Koen
		LBR_NaturalResources_NGA_20160708.shp	=	point locations of mines (mostly iron, 2 gold, 1 chromium), and w		Kellee Koen
	M:\Metrics\Liberia\01_Raw_data\Infrastructure	LBR_PowerPlants_NGA_20160708.shp	points		r Plant, Firestone Hydroelectric Power Plant, Mount Coffee Hydropowe	
:3			tif er	ecophysiographic land units (artificial or urban area, hot wet mou		Kellee Koen
		LBR_Forests_30m_BaseVue_2013.tif	tif ex	forests (deciduous, evergreen) 30m resolution from BaseVue 2		Kellee Koen
		LBR_Land_Cover_30m_BaseVue_2013.tif	tif er	landcover (deciduous forest, evergreen forest, shrub/scrub, gras		Kellee Koen
	M:\Metrics\Liberia\01_Raw_data\Landcover\Geoville\Liberia_Landcover_Forest_Map_v		tif	Geoville landcover product (forest, mangrove, settlements, gras	ecosystem extent	Geoville
	M:\Metrics\Liberia\01_Raw_data\Landcover\Geoville\TRAINING	(multiple)	-1	training data from Geoville (ask Max)		Geoville
		Land_cover_2004.shp	shp Vima	land cover with 11 classes - 1 class differs from above landcover		LISGIS
	M:\Metrics\Liberia\01_Raw_data\Landcover\Metria-Geoville Landcover 2015 Data\Raste			elevation (?)	NTFP NTFP	Jim Valenza
	M:\Metrics\Liberia\01_Raw_data\Landcover\Metria-Geoville Landcover 2015 Data\Raste		——————————————————————————————————————	slope as a percent	NTFP	Jim Valenza
	M:\Metrics\Liberia\01_Raw_data\Landcover\Metria-Geoville Landcover 2015 Data\Raste M:\Metrics\Liberia\01_Raw_data\Landcover\Metria-Geoville Landcover 2015 Data\Raste			slope as a percent Coquille landequer product (duplicate Ltkick)		Jim Valenza Jim Valenza
			tif eic	Geoville landcover product (duplicate lithink)	ecosystem extent	Jim Valenza
	M:\Metrics\Liberia\01_Raw_data\Landcover\Metria-Geoville Landcover 2015 Data\Raste M:\Metrics\Liberia\01 Raw_data\Landcover\Metria-Geoville Landcover 2015 Data\Raste		-	satellite imagery satellite imagery		Jim Valenza
)4 }5				satellite imagery		Jim Valenza
	M:\Metrics\Liberia\01_Raw_data\Landcover\Metria-Geoville Landcover 2015 Data\Raste M:\Metrics\Liberia\01_Raw_data\Landcover\Metria-Geoville Landcover 2015 Data\Raste	•	img tif	satellite imagery		Jim Valenza
		LBR Ag NGA 20160708.shp	points	farms and orchards		Kellee Koen
	M:\Metrics\Liberia\01_Raw_data\Landcover\NGA	LBR_Physiography_NGA_20160708.shp	points	beaches, lagoons, lakes, islands, mountains, hills, ridges, points,	FCOTOLIBISM2	Kellee Koen
	M:\Metrics\Liberia\01_Raw_data\Landcover\	lbr_ci_00	raster	no idea	, ECO (CO) (ISIVI:	Ivellee Ivoeli
	M:\Metrics\Liberia\01_Raw_data\LISGIS-Liberia\250 K		tif			LISGIS
		(multiple) county07_14	shp	appear to be print maps that have been georeferenced administrative units, with attributes (population, male/female, ho	l Jicakolde araa dancitii oto l	LISGIS
_	M:\Metrics\Liberia\01_Baw_data\LISGIS-Liberia\LISGIS Data.gdb\Admin\	district07 14	shp	administrative units, with attributes (population, male/female, ho		LISGIS
	M:\Metrics\Liberia\01_Raw_data\LISGIS-Liberia\LISGIS Data.gdb\Admin\	clan07_14	shp	administrative units, with attributes (population, male/female, no administrative units, with attributes (population, male/female, ho		LISGIS
	M:\Metrics\Liberia\01_Raw_data\LISGIS-Liberia\LISGIS Data.gdb\FDA	(multiple)	shp	22	asenoias, area, acrisity, etc.j	LISGIS
	M:\Metrics\Liberia\01_Raw_data\LISGIS-Liberia\LISGIS Data.gdb\FDA	forest_concessions	shp	fr forest concessions, some attribute data (e.g. area, company, fee	timher	LISGIS
_	M:\Metrics\Liberia\01_Raw_data\LISGIS-Liberia\LISGIS Data.gdb\FDA	Timber_Sale_Contract_3_utm	•	timber sales, some attribute data (e.g. area, company, ret		LISGIS
_	M:\Metrics\Liberia\01_Raw_data\LISGIS-Liberia\LISGIS Data.gdb\Locality	lib_locality08	shp points	points with names, total, male, female, HH,	tumber beneficiaries	LISGIS
_		-	•			LISGIS
	M:\Metrics\Liberia\01_Raw_data\LISGIS-Liberia\LISGIS Data.gdb\Plantation M:\Metrics\Liberia\01_Raw_data\LISGIS-Liberia\LISGIS Data.gdb\Plantation	plantations lib_landcover_frm	points	 points with various attributes (company name, can't tell what mo land cover with 11 classes plus one unknown (RURAL, forest, wa 		LISGIS
,			shp Access	Fland cover with It classes plus one diffiliowit (momAL, rolest, wa E Access database with tables from most of the below GIS files, I I		LISGIS
		mpea_nimac_gis_vector (multiple)				LISGIS
	M:\Metrics\Liberia\01_Raw_data\LISGIS-Liberia\mpea_nimac_gis_vector.mdb\administra		shp	Administrative units (polygons and lines, including international barries boundaries roads (outside Liberia) rivers (outside Liberia)	· · · · · · · · · · · · · · · · · · ·	LISGIS
	M:\Metrics\Liberia\01_Raw_data\LISGIS-Liberia\mpea_nimac_gis_vector.mdb\africa M:\Metrics\Liberia\01_Raw_data\LISGIS-Liberia\mpea_nimac_gis_vector.mdb\africa	(multiple) elevation	shp shp	Africa boundaries, roads (outside Liberia), rivers (outside Liberia polygon format elevation file	ij, erevacion (inoluumig Liberia), lakes	LISGIS
_	M:\Metrics\Liberia\01 Raw_data\LISGIS-Liberia\mpea_nimac_gis_vector.mdb\firestone	(multiple)	shp	data on firestone: boundary, camps, roads, villages		LISGIS
	M:\Metrics\Liberia\01_Raw_data\LISGIS-Liberia\mpea_nimac_gis_vector.mdb\harper		shp		l s, cemetary, ocean, river, road, sand, urban, vegetation (mangroves, ric	
		(multiple)			is, cemetary, ocean, river, road, Sand, druan, vegetation (mangroves, fici -	LISGIS
-	M:\Metrics\Liberia\01_Raw_data\LISGIS-Liberia\mpea_nimac_gis_vector.mdb\hydrology		points	points with bay names	 	LISGIS
			shp	river network with attributes: river/stream, perennial/permanent, r	mesn water, non-timber rolest products (accessibility)	
	M:\Metrics\Liberia\01_Raw_data\LISGIS-Liberia\mpea_nimac_gis_vector.mdb\hydrology		shp	polygon		LISGIS
	M:\Metrics\Liberia\01_Raw_data\LISGIS-Liberia\mpea_nimac_gis_vector.mdb\hydrology		points	points with features: ruin, pool, mt, rdge, hlls, isl, mt		LISGIS
	M:\Metrics\Liberia\01_Raw_data\LISGIS-Liberia\mpea_nimac_gis_vector.mdb\hydrology		shp	polygons with attributes: island/water/foreshore		LISGIS
	M:\Metrics\Liberia\01_Raw_data\LISGIS-Liberia\mpea_nimac_gis_vector.mdb\hydrology		shp	coastline polyline file with 9 dams/weirs		LISGIS
	M:\Metrics\Liberia\01_Raw_data\LISGIS-Liberia\mpea_nimac_gis_vector.mdb\hydrology		shp		fresh water	LISGIS



Peru
Good policy Umbrella
Good understanding of ESS
Decent data
Moving towards institutionalization

Liberia
Good policy Umbrella
Rudimentary understanding of ESS
No data
Building foundations

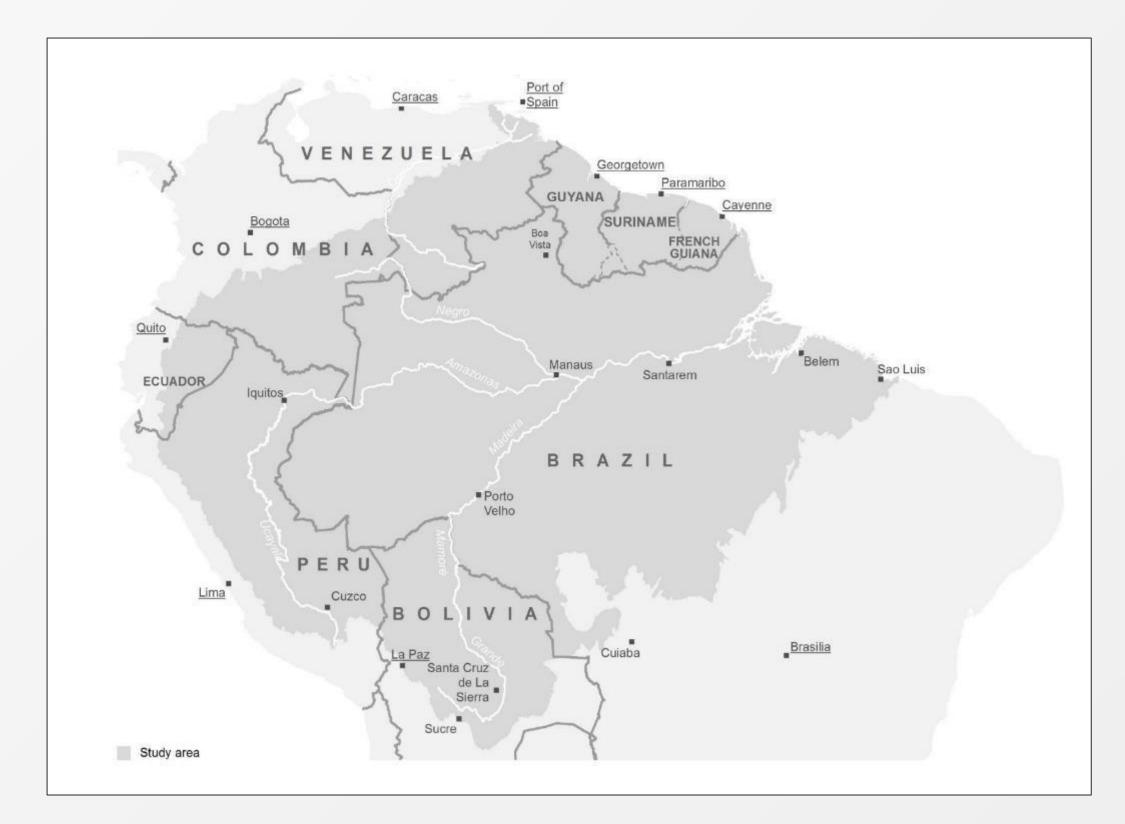
MENC: WHERE WE HAVE MAPPED



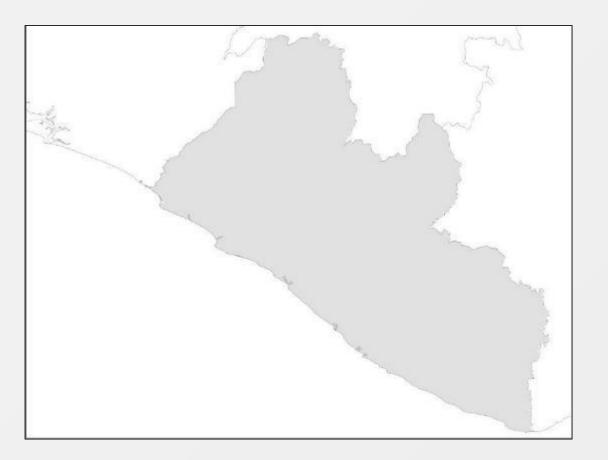
MADAGASCAR



CAMBODIA



AMAZONIA



LIBERIA (2016)



WHAT WE HAVE MAPPED

- Biodiversity
- Climate mitigation
- Fresh water
- Non-timber forest products
- Fisheries
- Climate adaptation
- Nature tourism







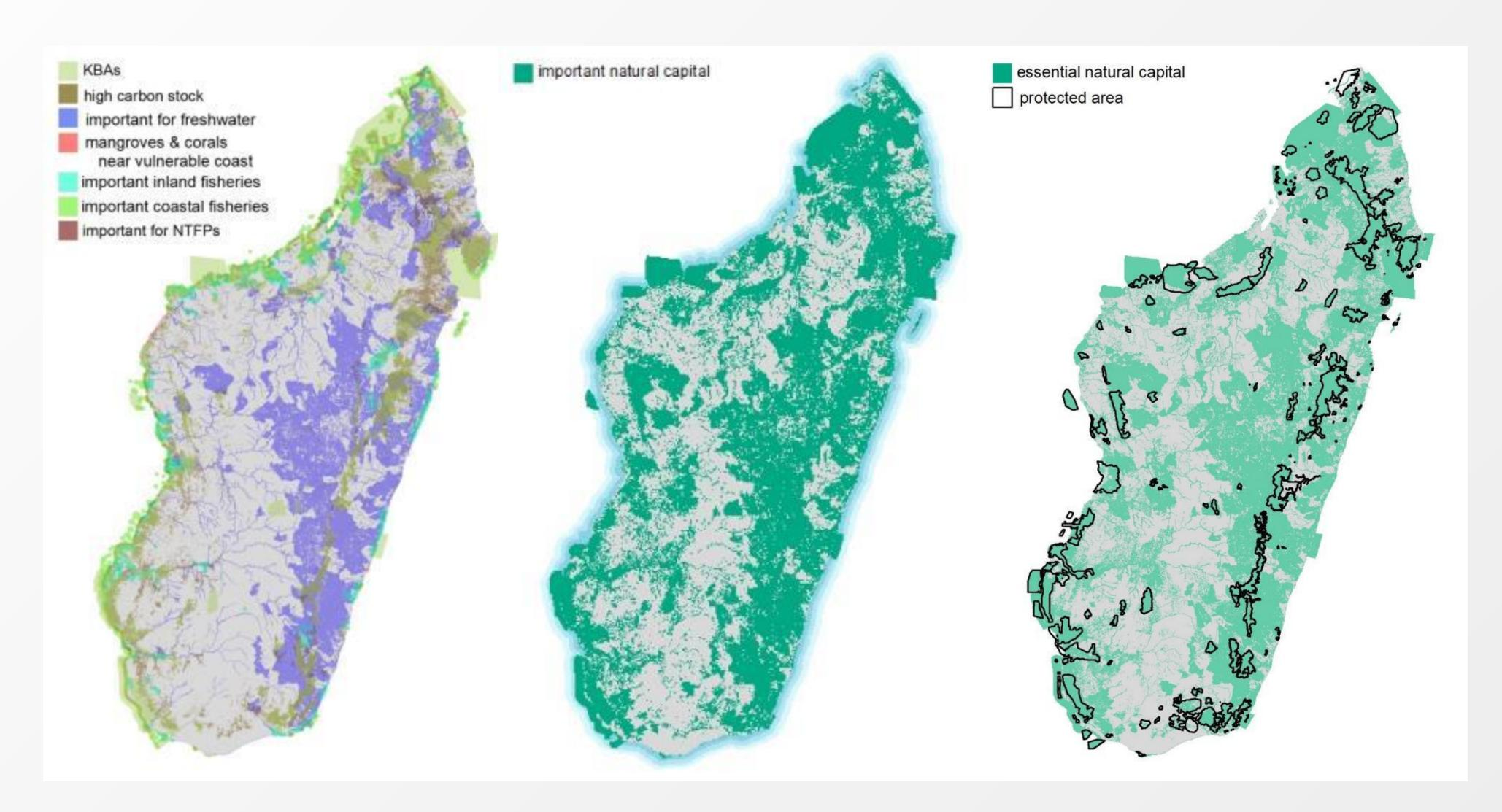


ALL NATURAL CAPITAL

All natural capital

Combined

Protected areas





APPLICATIONS: PRIORITIZATION



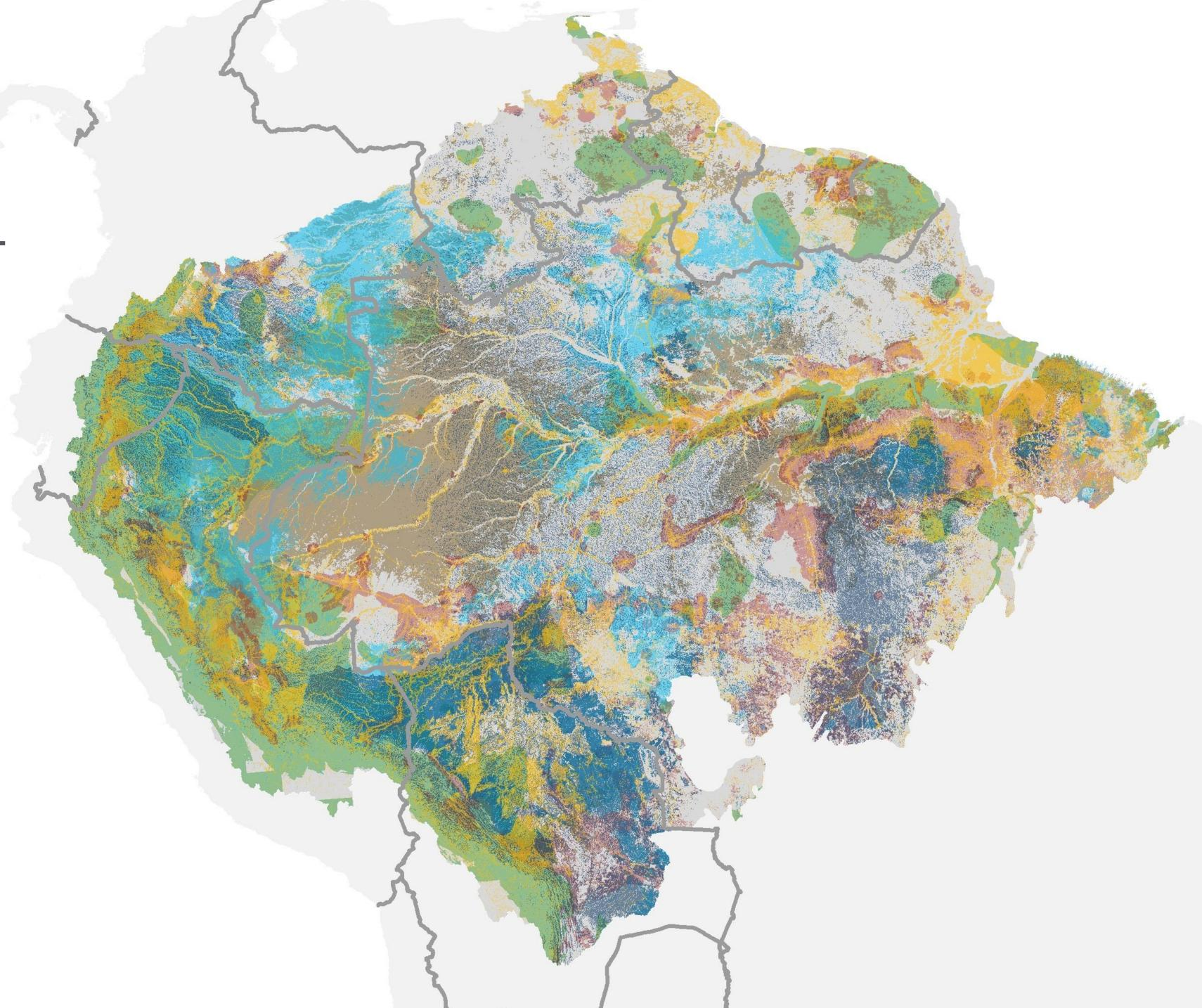




ALL NATURAL CAPITAL

Threshold-based approach: Top 20% of pixels

- Biodiversity
- Forest carbon stock
- Fresh water
- Potential emissions from deforestation
- Non-timber forest products
- Flow regulation under climate change





ACKNOWLEDGEMENTS

CI EVA Team:

Daniel Juhn (co-PI)

Rosimeiry Portela (co-PI)

Hedley Grantham (Technical lead)

Mahbubul Alam

Ivo Encomenderos

Fabiano Godoy

Miro Honzak

Trond Larsen

Kim Reuter

Ana Maria Rodriguez

Claudio Schneider

Lucho Espinel

Max Wright

Peru Govt:

MINAM

ARA

ALA

AAA

ANA

INEI

Clark Labs:

Stefano Crema

World Bank

WAVES

Glenn-Marie

Lange

Wageningen University

Lars Hein

CSIRO:

Simon Ferrier

Tom Harwood

Andrew Hoskins

Justin Perry

Kristen Williams

UNSD

Carl Obst

Alessandra Alfieri















THANKYOU

djuhn@conservation.org

Peru Ecosystem Accounts: http://goo.gl/cvtUeO